

Redbank Exploration Project NT

25k Geological Map Series

### RKP-Redbank Prospect Geographic Information Systems

A geographic information system (GIS) is a computer system for capturing, storing, checking, and displaying data related to positions on Earth's surface.

RKP-Redbank Prospect 1,632.99 km<sub>2</sub>

Geological mapping is fundamental to any exploration project.

Effective mineral exploration requires an in-depth understanding of the lithological and structural controls of mineralisation.

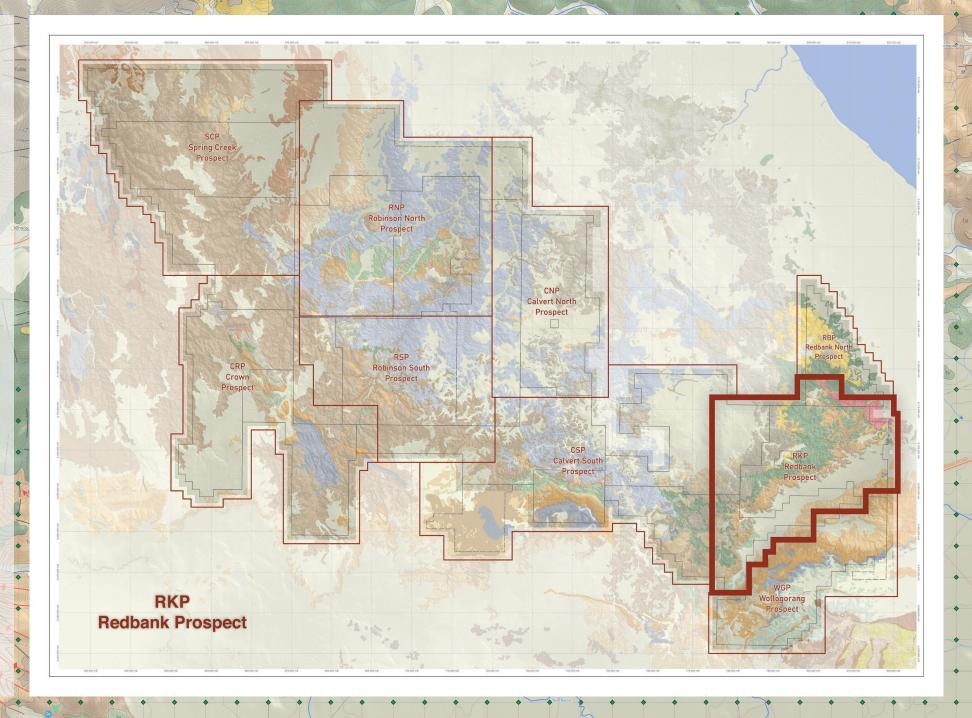
These insights must be gained through geological mapping at the early stages of the exploration program. Mapping is a cost-effective exploration tool and a project-generative process that delivers tangible benefits to all exploration programs.

A good geological map not only provides focus to an exploration program, it also clearly communicates the economic potential of a project to stake holders. Geologists strive to know the composition and structure of Earth matter and depict information in GIS format. This provides basis for comparisons and facilitates analysis to offer results that can benefit our future.

The Redbank GIS team are currently focused around the area of Digital Mapping.

We understand that at the heart of any Geographical Information System (GIS) is the map database. The efficiency of the GIS is therefore related to the accuracy and reliability of the related map data.







RKP-Redbank Prospect
Contents – GIS Layers & Images



1. RKP-Redbank Prospect Regional location

RKP-Redbank Prospect 1,632.99 km2

2. Contents

RKP-Redbank Prospect Map Book content.

. Exploration Licences

The RKP-Redbank Prospect covers several exploration licences, the mapping has included a 2km buffer zone around the RKP-Exploration Licence area

I. Geological Map

RKP-Redbank Prospect digitisation and attribution of Geological layers available in the exploration folder

5. Hydrocarbons Map

Hydrocarbon classifications have been completed by John Beeson, these layers are fully attributed and available on our server for further investigations.

6. Satellite Imagery

The highest quality satellite imagery for the RKP, pix50cm World Imagery tiles have merged and then clipped to the RKP prospect boundary

7. Digital Elevation Model (DEM)

This DEM is available in the workspace, there has been a contour layer extracted at 5m intervals, this DEM is also available for the "Discover 3D" module within MapInfo

8. Hydrology Layers

Detailed hydrology, Rivers, Creeks and Catchment layers are fully attributed and these layers have been supplied as individual catchment areas, as well as a combined hydrology layer

9. 2021-Soil Samples

2455 Soil sample points in the RKP, A MapInfo Heatmap layer has been extracted.

10. 2021-Stream Samples

8 Stream sample points in the RKP, A MapInfo Heatmap layer has been extracted.

11. 2021-Rock Samples

165 Rock sample points in the RKP, A MapInfo Heatmap layer has been extracted.

12. NTGS-Stream Sediments (Heat Map)

61 Stream sample points in the RKP, A MapInfo Heatmap layer has been extracted.

13. Drillholes (Historical)
973 historical drillholes

1. Drillholes (2021)

30 Drillholes completed in 2021, 1 Stratigraphic Drillhole.

15. Geophysics Image (TMIRTP-Tilt)

Total magnetic intensity (TMI) -reduced to pole - Tilt filter

16. Geophysics Image (TMIRTP)

Total magnetic intensity (TMI) -reduced to pole

17. Geophysics Image (TMIRTP-1VD)

Total magnetic intensity (TMI) -reduced to pole First vertical derivative.

18. Geophysics Image (KThUr-Ternary)

Ternary radioelement potassium(K)-thorium(Th)-uranium(U) channel data. The image is a red-green-blue (RGB) composite using a histogram-equalised colour-stretch for each of the three channels.

19. Areas of Interest

Detailed Areas of Interest from Mike Hannington, Allan Ronk, John Beeson, Mat Cooper, NTGS, and the digitising process David Hantke

20. Areas of Interest (AEM-ET)

Regional Government and Historical Open File Airborne Electromagnetic (AEM) Early Time Channel AEM Composite (ET) Time Domain Surveys Only

21. Areas of Interest (AEM-MT)

Regional Government and Historical Open File Airborne Electromagnetic (AEM) Middle Time Channel AEM Composite (MT) Time Domain Surveys Only

22. Areas of Interest (AEM-LT)

Regional Government and Historical Open File Airborne Electromagnetic (AEM) Late Time Channel AEM Composite (LT) Time Domain Surveys Only

23. MapInfo Workspace Location

The RKP MapInfo Workspace has been set-up and available in the RBK-Exploration Folder, this workspace is our Exploration Database Master for the RKP Redbank Prospect.






# RKP-Redbank Prospect Exploration Licences

The RKP-Redbank Prospect covers several exploration licences, the mapping has included a 2km buffer zone around the RKP-Exploration Licence area

Granted Production

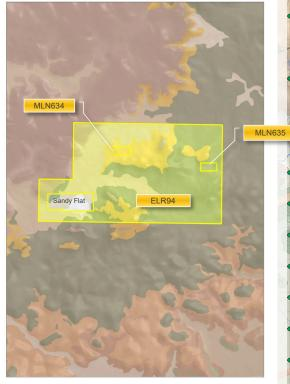






### 25k-Geological Map Series Exploration Licences

Insert Map








Redbank Exploration Project NT
25k Geological Map Series
RKP-Redbank Prospect
Geological Map

The RKP-Redbank Prospect has now been totally digitised and has been placed on our server.


This map has a very high level of detail including Geology, Satellite Imagery, Hydrology, Topography and DEM.







#### 25k-Geological Map Series Redbank Formations



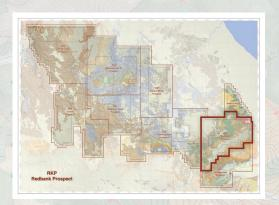
Geological units have been fully attributed in all individual layers, there is also a combined Geology layer with our Redbank codes and hydrocarbon classifications Contact boundaries are approximate and will be updated as field data becomes available.



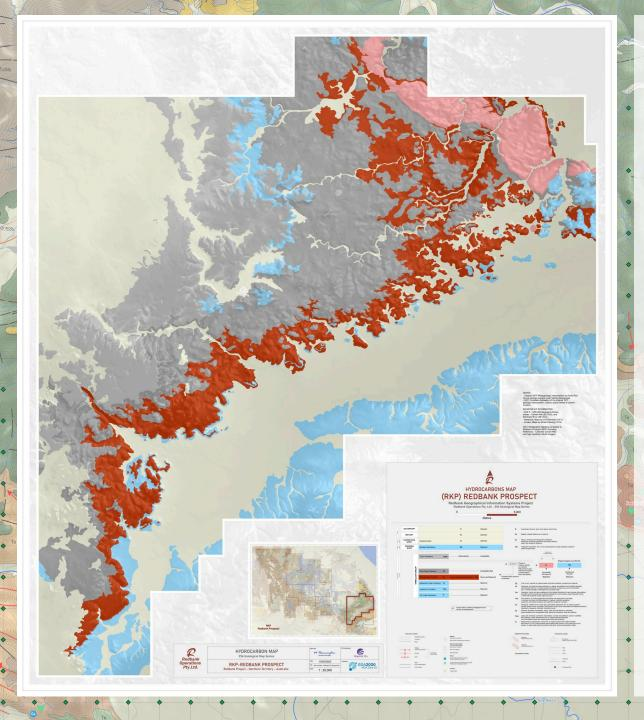


Redbank Exploration Project NT
25k Geological Map Series
RKP-Redbank Prospect
Hydrocarbon Map


Hydrocarbon classifications have been completed by John Beeson, these layers are fully attributed and available on our server for further investigations.







### 25k-Geological Map Series Hydrocarbons Map



Hydrocarbon units have been fully attributed in all individual layers, there is also a combined Geology layer with our Redbank codes and hydrocarbon classifications





Redbank Exploration Project NT
25k Geological Map Series
RKP-Redbank Prospect
Satellite Imagery

The highest quality satellite imagery has been clipped to RKP boundary and available on our server.







### 25k-Geological Map Series Satellite Imagery



RKP-Imagery has been extracted from the pix50cm World Imagery tiles, these super high resolution imagery tiles have been extracted to the RKP and then merged into one layer, this layer has then been clipped to the RKP prospect boundary and available on our server, this process is supplied in a MapInfo mrr file, which is super efficient and a processor friendly system for workflow.






Redbank Exploration Project NT
25k Geological Map Series
RKP-Redbank Prospect
Digital Elevation Model


This DEM is available in the workspace, there has been a contour layer extracted at 5m intervals, this DEM is also available for the "Discover 3D" module within MapInfo.







### 25k-Geological Map Series DEM-Digital Elevation Model



The 1 second SRTM derived DEM-H Version 1.0 is a 1 arc second (~30 m) gridded digital elevation model (DEM) that has been hydrologically conditioned and drainage enforced. The DEM-H captures flow paths based on SRTM elevations and mapped stream lines, and supports delineation of catchments and related hydrological attributes



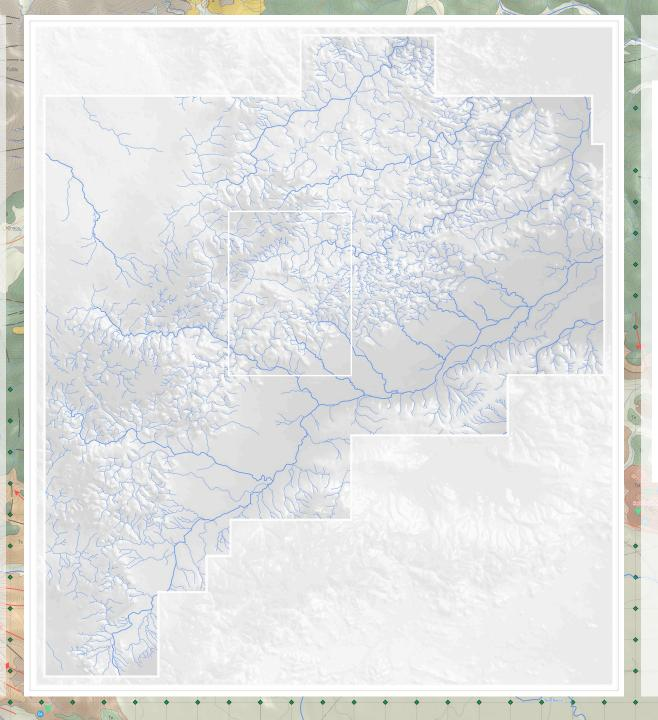


Redbank Exploration Project NT
25k Geological Map Series
RKP-Redbank Prospect
Hydrology

Detailed hydrology layers are available in the workspace. Rivers, Creeks and Catchment layers are fully attributed and these layers have been supplied as individual catchment areas, as well as a combined hydrology layer.

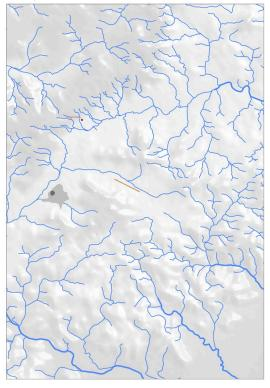






#### 25k-Geological Map Series Hydrology

#### Insert Map



Rivers, Creeks and the catchments for these watercourses have been meticulously digitised and have been fully attributed in the database.

As our prospects have high rainfall and erosion these watercourse catchments could be valuable for investigation & detection from soil & stream samples





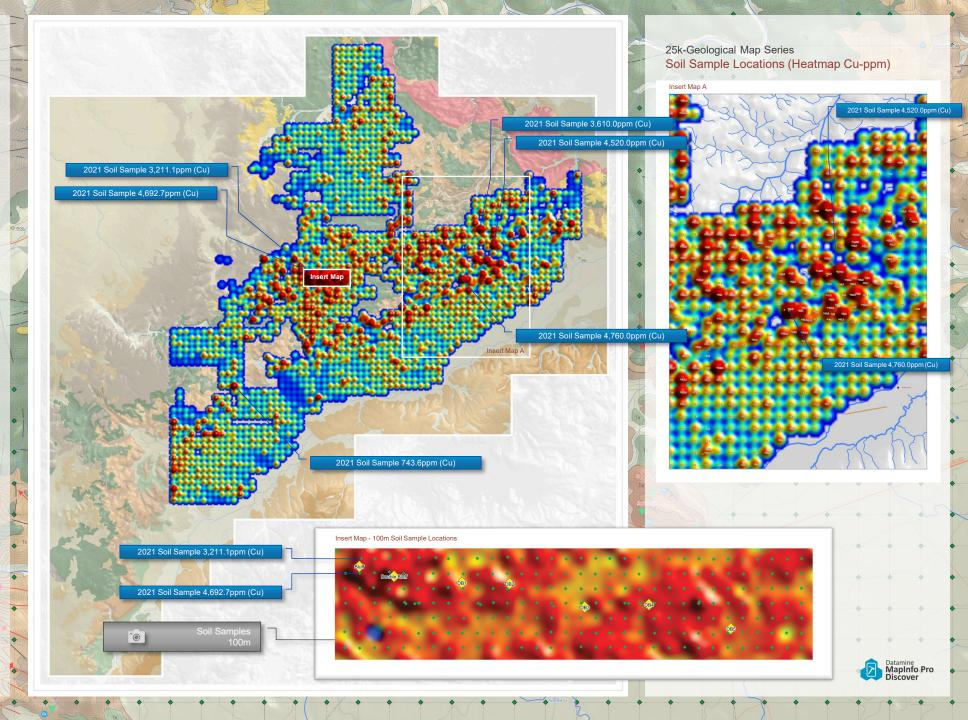
# RKP-Redbank Prospect 2021-Soil Samples

2452 Soil Sample locations

Heatmap created showing 2452 soil sample locations with the highest @ 4,760.0Cu-ppm









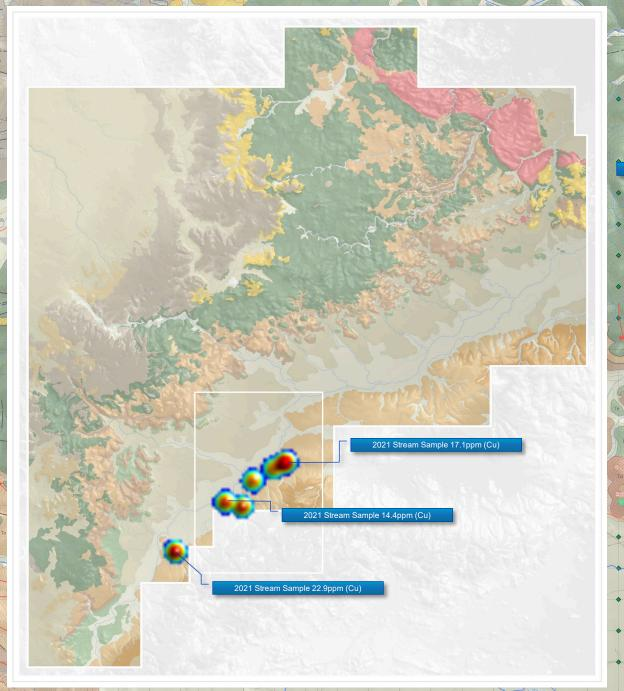
# RKP-Redbank Prospect 2021-Stream Samples

8 Stream Sample locations

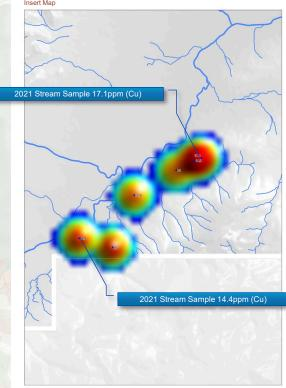
Heatmap created showing 8 stream sample locations







25k-Geological Map Series
Stream Sample Locations (Heatmap Cu-ppm)







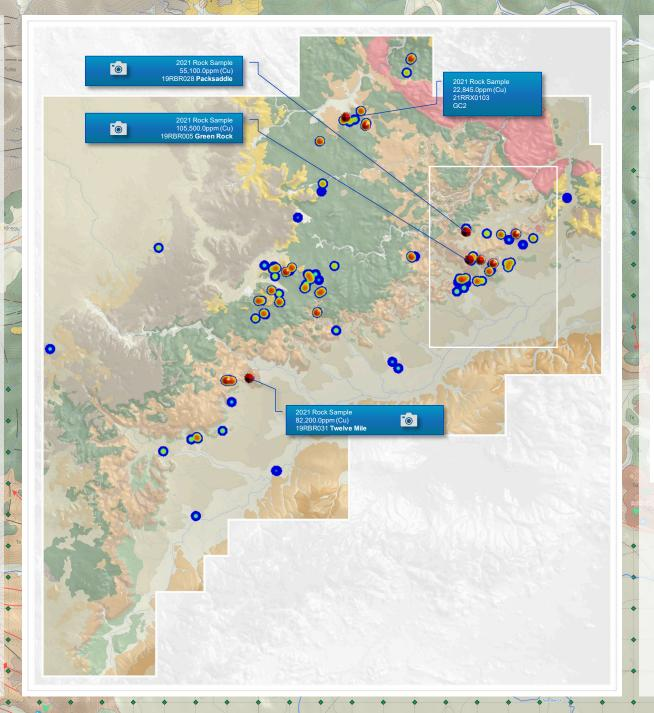
# RKP-Redbank Prospect 2021-Rock Samples

165 Rock Sample locations

Heatmap created showing 165 Rock sample locations

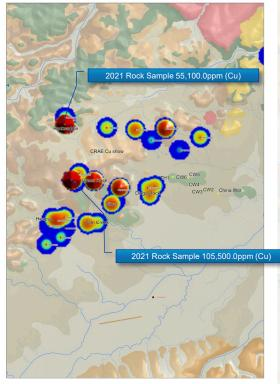






25k-Geological Map Series
Rock Sample Locations (Heatmap Cu-ppm)

Insert Map



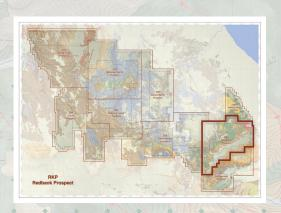




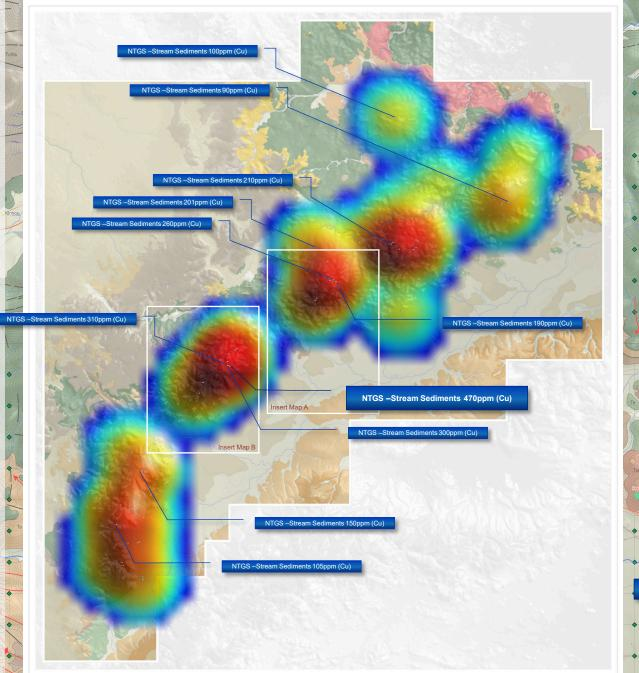
# RKP-Redbank Prospect NTGS-Stream Sediments

90+ppm-Cu Heatmap

There are 61 Stream Sediment sample points in the RKP that have 90+ppm of Cu.







25k-Geological Map Series 90+ppm – Cu Heatmap

NTGS -Stream Sediments 260ppm (Cu) NTGS –Stream Sediments 470ppm (Cu)



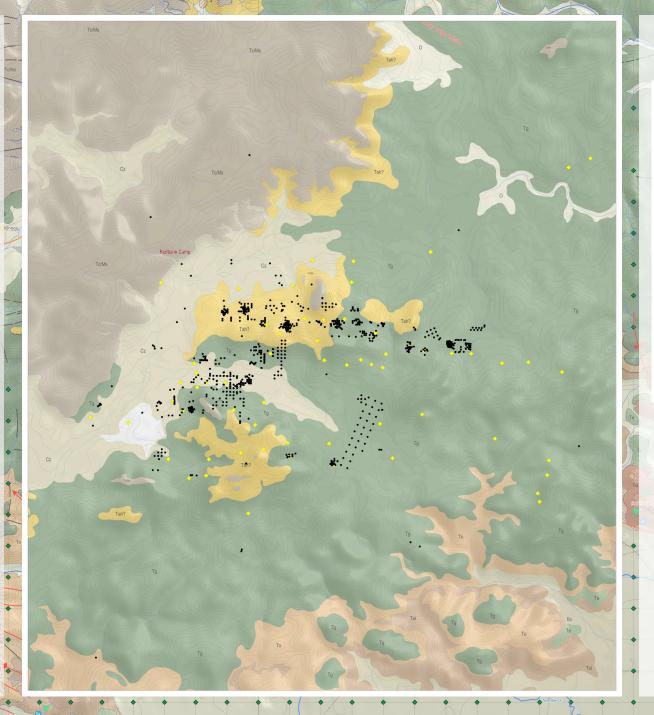
# RKP-Redbank Prospect Drillholes (Historical)

973 Historical Drillhole locations

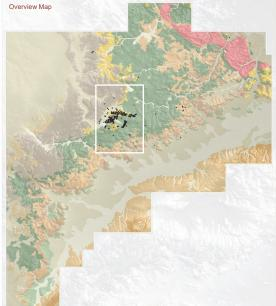
The historical database has 973 Drillholes







25k-Geological Map Series Drillholes (Historical)





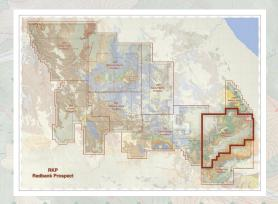


# RKP-Redbank Prospect Drillholes (2021)

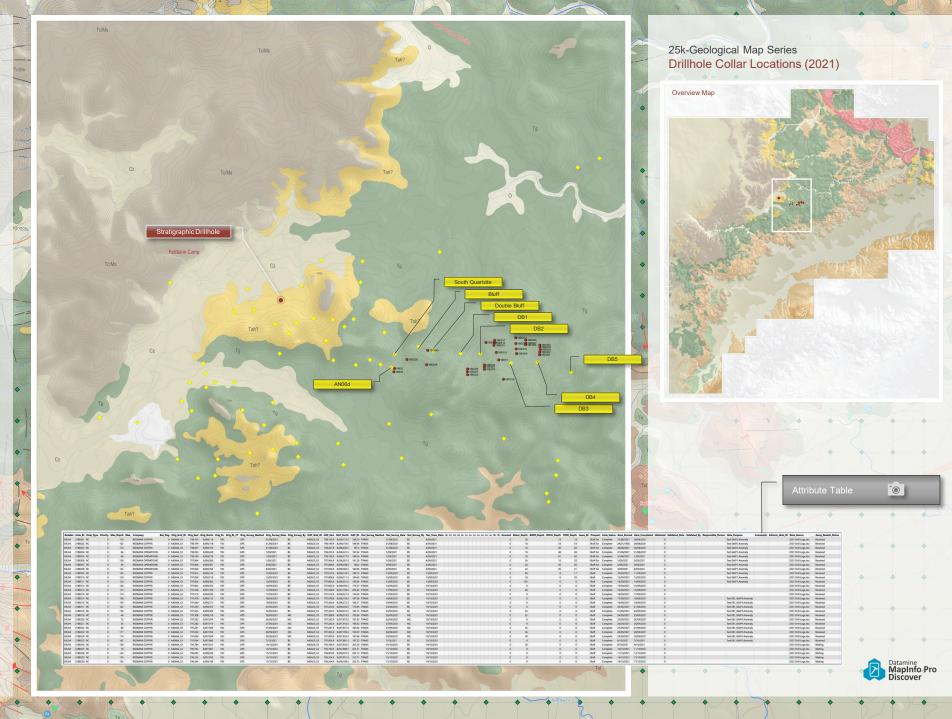
30 Drillhole locations – 1 Stratigraphic Drillhole

30 Drillhole collar locations completed in 2021 1 Stratigraphic Drillhole completed in 2021












## **RKP-Redbank Prospect**

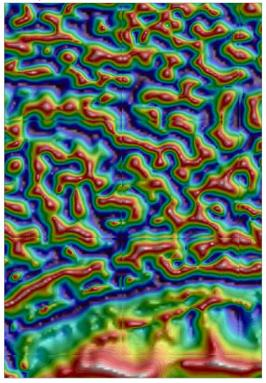
Geophysics Images
Derived from NTGS Government Aeromagnetic Surveys
Total magnetic intensity (TMI) - reduced to pole
Tilt filter







25k-Geological Map Series TMIRTP-Tilt-nesun 99 wet

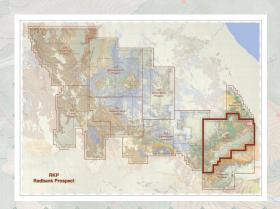




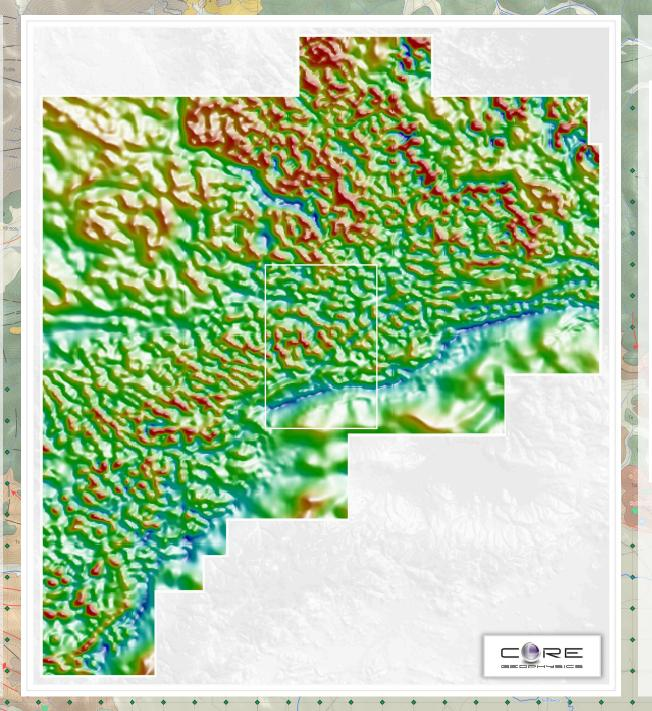


## **RKP-Redbank Prospect**

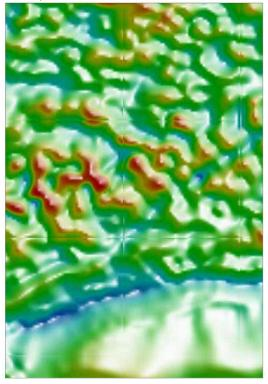
Geophysics Images
Derived from NTGS Government Aeromagnetic Surveys
Total magnetic intensity (TMI) - reduced to pole







25k-Geological Map Series TMIRTP-nesun 99 wet








Redbank Exploration Project NT
25k Geological Map Series
RKP-Redbank Prospect

Geophysics Images
Derived from NTGS Government Aeromagnetic Surveys
Total magnetic intensity (TMI) - reduced to pole
First vertical derivative








25k-Geological Map Series TMIRTP-1VD-he-g

nsert Map



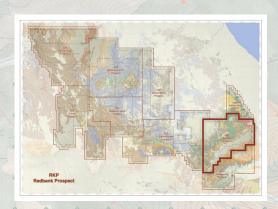




# **RKP-Redbank Prospect**

Geophysics Images


Derived from NTGS Government Aeromagnetic Surveys
Ternary radioelement potassium(K)-thorium(Th)uranium(U) channel data. The image is a red-green-blue
(RGB) composite using a histogram-equalised colourstretch for each of the three channels.







25k-Geological Map Series KThUr-Ternary-he-rgb







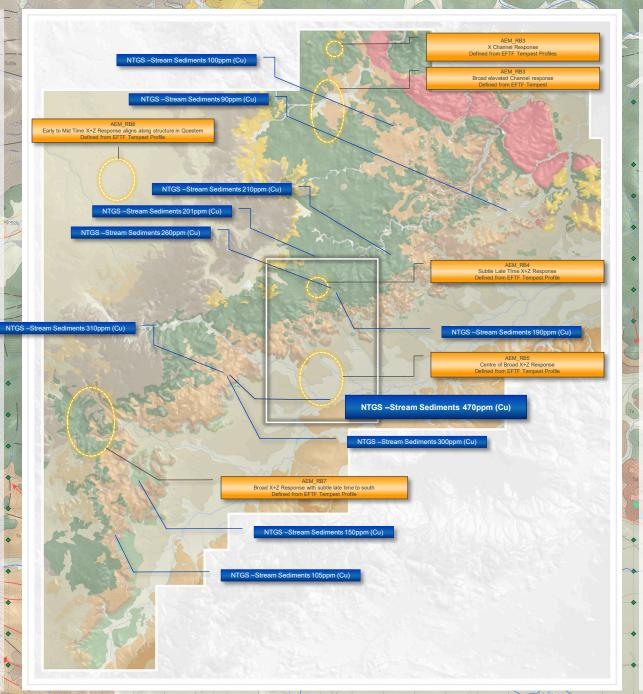
# RKP-Redbank Prospect Areas of Interest (AOI)

AOI's available in the workspace include

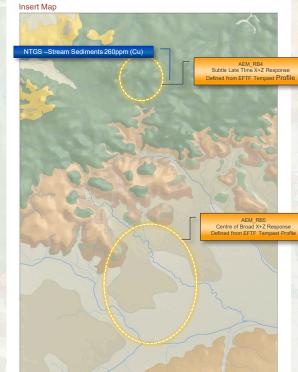
- Airborne Electromagnetics (Mat Cooper)
- Geophysical AOI (Mike Hannington)
- NTGS Stream Sediments (90+ppm Anomalies)







### 25k-Geological Map Series Areas of Interest





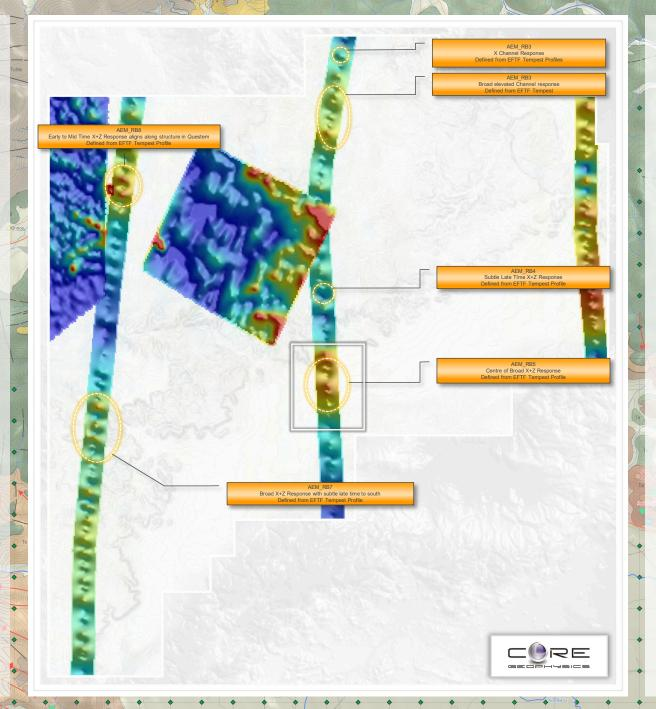


# RKP-Redbank Prospect Areas of Interest (AOI)

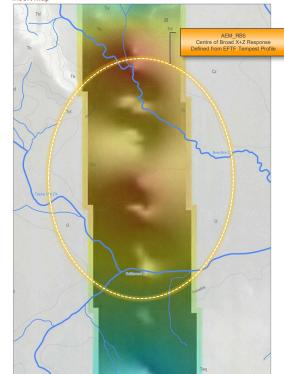
Regional Government and Historical Open File Airborne Electromagnetic (AEM) Early Time Channel AEM Composite (ET) Time Domain Surveys Only







### 25k-Geological Map Series Early Time Channel AEM (ET)





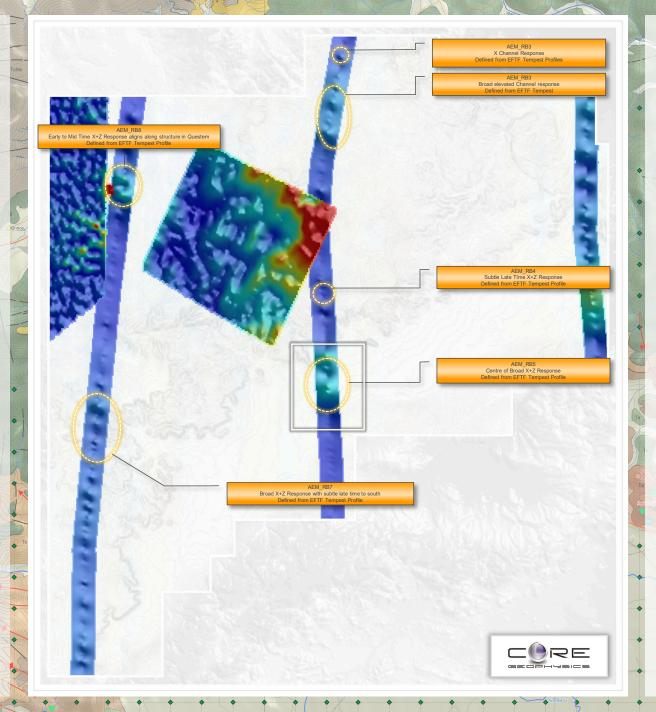


# RKP-Redbank Prospect Areas of Interest (AOI)

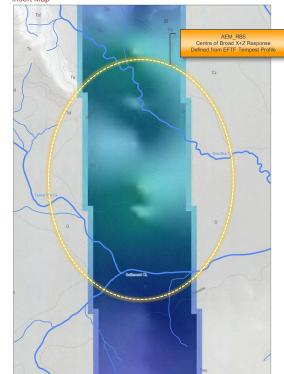
Regional Government and Historical Open File Airborne Electromagnetic (AEM) Middle Time Channel AEM Composite (MT) Time Domain Surveys Only







### 25k-Geological Map Series Middle Time Channel AEM (MT)





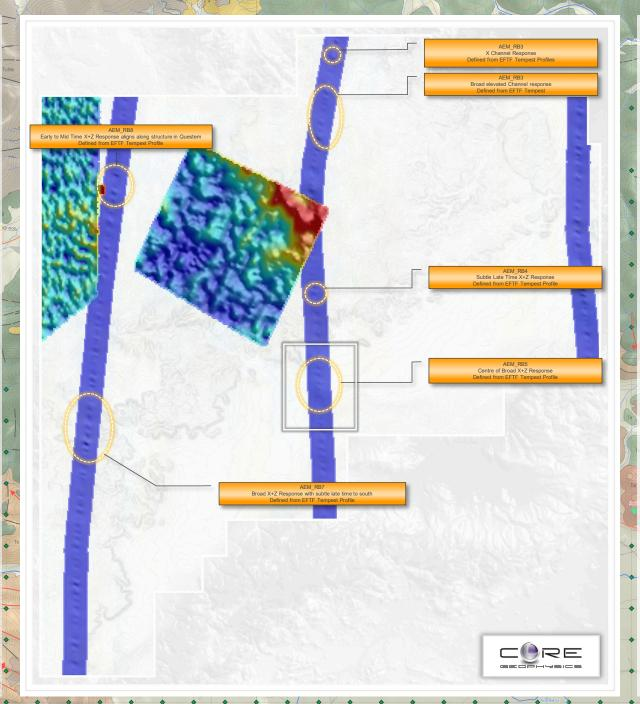


# RKP-Redbank Prospect Areas of Interest (AOI)

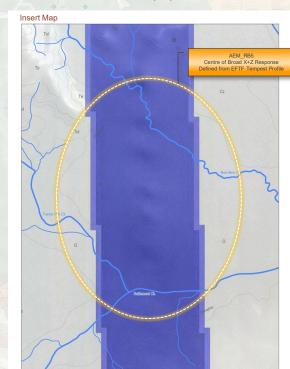
Airborne Electromagnetic (AEM)
Late Time Channel AEM (LT) - (Mat Cooper)








#### 25k-Geological Map Series Late Time Channel AEM (LT)



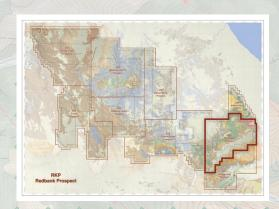




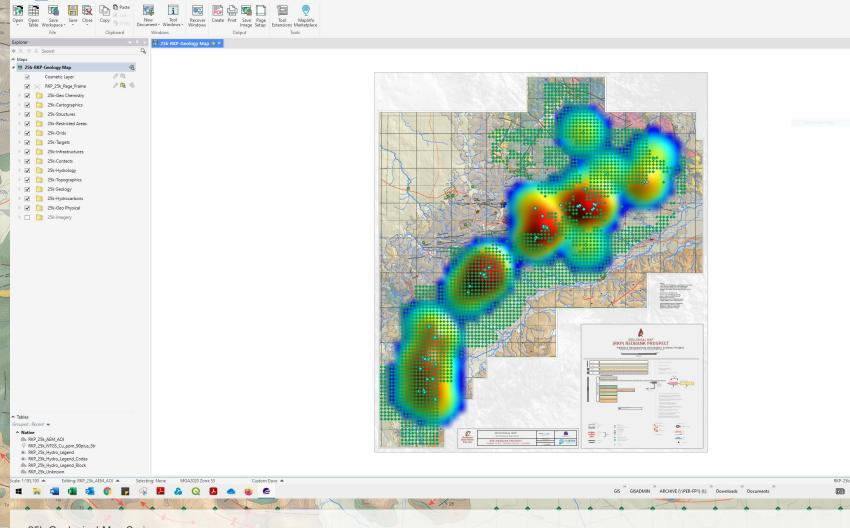
Redbank Exploration Project NT
25k Geological Map Series
RKP-Redbank Prospect

**MapInfo Workspace** 

The RKP MapInfo Workspace has been set-up and available in the RBK-Exploration Folder, this workspace is our base dataset for the RKP







25k-Geological Map Series

MapInfo Workspace Location

